Hadrian's Wall: A Journey Through History and Heritage

An Enduring Legacy

Stretching across the rugged landscapes of northern England, Hadrian's Wall stands as a testament to the power and ambition of the Roman Empire. Built over 1,800 years ago, this colossal fortification marked the northwestern frontier of the Roman province of Britannia. Named after Emperor Hadrian, who Free Downloaded its construction, the wall has endured centuries of conflict and change, leaving behind a rich legacy that captivates historians and visitors alike.

Today, Hadrian's Wall is recognized as a UNESCO World Heritage Site, its ruins stretching for 73 miles (118 kilometers) across the counties of Northumberland and Cumbria. From the rugged crags of Cawfields Quarry to the tranquil shores of Bowness-on-Solway, the wall's remnants invite exploration and discovery. A journey along its path offers a glimpse into the lives of Roman soldiers, the people they encountered, and the events that shaped the destiny of Britain.



Hadrian's Wall: History and Guide

\star 🛧 🛧 🛧 4.6 c	λ	ut of 5
Language	:	English
File size	:	3403 KB
Text-to-Speech	:	Enabled
Screen Reader	:	Supported
Enhanced typesetting	:	Enabled
Word Wise	:	Enabled
Print length	:	219 pages
Lending	:	Enabled



From Frontier to Heritage

Hadrian's Wall was built between AD 122 and 128 as part of Emperor Hadrian's grand scheme to fortify the Roman Empire's northern bFree Downloads. The wall served as a physical barrier against the fierce tribes of Caledonia, known today as Scotland. Over time, the wall became a sophisticated defense system, featuring a series of forts, milecastles, and watchtowers. It also acted as a vital trade route and a melting pot of cultures, where Roman soldiers, traders, and local communities interacted.

Following the collapse of Roman rule in Britain, Hadrian's Wall fell into disrepair. However, its ruins remained a source of fascination and inspiration. In the 18th century, antiquarians and scholars began to explore and document the wall, sparking a renewed interest in its history. The 19th and 20th centuries saw extensive archaeological excavations, revealing new insights into the lives of those who lived and worked along the frontier.

Unveiling the Past

Archaeological excavations along Hadrian's Wall have unearthed a wealth of artifacts and structures that provide valuable insights into Roman life and military strategy. The forts, such as Vindolanda, Housesteads, and Chesters, have yielded troves of inscriptions, pottery, coins, and weapons, shedding light on the daily lives of Roman soldiers and their families. Milecastles and watchtowers, spaced along the wall at regular intervals, have revealed the sophisticated surveillance and communication systems used to guard the frontier. In addition to military remains, archaeological discoveries have uncovered civilian settlements, temples, and altars, indicating the presence of a vibrant local population. The Vindolanda tablets, wooden writing tablets found at the Vindolanda fort, provide a rare glimpse into the personal lives of Roman soldiers, offering tantalizing glimpses of their hopes, fears, and relationships.

Iconic Sites

Hadrian's Wall is dotted with numerous iconic sites that offer a unique glimpse into the past. Here are some of the most notable landmarks:

- Vindolanda: A remarkably preserved Roman fort with a museum showcasing its archaeological treasures, including the Vindolanda tablets.
- Housesteads Fort: The most complete and excavated Roman fort along the wall, providing an immersive experience of Roman military life.
- Chesters Fort: Home to a fascinating museum that tells the story of Hadrian's Wall and its surroundings.
- Birdoswald Roman Fort: A picturesque fort set in a stunning location overlooking the River Irthing.
- Cawfields Quarry: A dramatic gorge where the wall was quarried from the local sandstone.
- Bowness-on-Solway: A Roman coastal fort that marks the western end of the wall.

Exploring the Wall


Hadrian's Wall is a popular destination for hikers and cyclists, offering a unique way to experience its beauty and history. The Hadrian's Wall Path National Trail follows the entire length of the wall, providing a challenging yet rewarding journey. Along the way, hikers and cyclists can explore the ruins, visit museums, and soak in the stunning landscapes.

The wall is also accessible by car, with numerous access points and visitor centers. Visitors can choose to explore specific sections of the wall or embark on a longer journey to discover its full extent. Whether on foot, by bike, or by car, exploring Hadrian's Wall is an unforgettable experience that combines history, archaeology, and natural beauty.

A Timeless Wonder

Hadrian's Wall stands as a timeless wonder, a testament to human ingenuity and ambition. Its ruins evoke the echoes of a distant past, inviting us to explore the lives of those who lived and defended this remarkable frontier. From its military origins to its enduring legacy as a UNESCO World Heritage Site, the wall continues to captivate and inspire. Whether you hike its rugged path, marvel at its archaeological treasures, or simply ponder its enduring presence, Hadrian's Wall offers a profound connection to history and heritage.

Discover more about Hadrian's Wall and plan your journey at the official website: www.hadrians-wall.org




Hadrian's Wall: History and Guide ★★★★★ 4.6 out of 5 Language : English

File size: 3403 KBText-to-Speech: EnabledScreen Reader: SupportedEnhanced typesetting : Enabled


Word Wise Print length Lending : Enabled : 219 pages : Enabled





Learn to Make the Perfect Tapas Dishes Through the Amazing Recipes

If you're looking to learn how to make the perfect tapas dishes, then you need to check out this amazing book. With over 100 recipes, this book will...



Unlock the Secrets of Publishing Law: A Comprehensive Guide for Success

Embark on a literary journey where the complexities of publishing law are demystified in The Law In Plain English For Publishers. This indispensable guide empowers authors,...